Item available for public inspection in the Clerk's office during regular business hours (Monday – Friday, 9 AM – 5 PM)

## February 20, 2024 Regular Meeting

Item #7i. - Presentation



Forest Service "Travel Management" rules require the INF to designate roads, trails, and areas that are open to snow mobile use.

\*Snow mobile use is covered under "Subpart C"

Status Quo (without subpart C)
The entire Inyo NF is open to OSV use,
except where it is specifically prohibited.



# The purpose of this project is to effectively manage over-snow vehicle (OSV) use on the INF by using the required criteria (36 CFR 212.55):

- \*Minimize impacts to natural and cultural resources
- \*Ensure that OSV use is designated only where there is adequate snow
- \*Minimize conflicts among various uses
- \*Provide access & recreational opportunities
- \*Promote safety of all users

How subpart C will change the status quo: All areas not specifically designated for OSV will be CLOSED to OSV use.





#### **Current proposed action**

- \*Designates ~305,000 acres in 16 areas
  - \*~1,300 miles of ungroomed OSV trails
  - \*~107 miles of groomed trails
- \*Proposed management actions to reduce resource damage
- \*Proposed activities to support enforcement, monitoring, facility maintenance, etc.



# Why is Mono County involved? Cooperating Agency

"Any Federal, State or Local agency that has jurisdiction by law or special expertise (40 CFR 1508.5)

\*Jurisdiction by law means the agency has authority to approve a proposal

\*MoCo Road ownership

\*Special expertise is more than just having an interest in a Federal action

\*Use data, recreation etiquette and site management considerations

\*By Federal regulation, the INF reserves exclusive decision-making authority on all decisions during the planning process



### Why is Mono County involved? Cooperating Agency

### Responsibilities

- \* Participate in conversations to review the proposed action and develop alternatives, as invited:
  - \*Provide data as requested
- \*Consideration of County owned roads w/in INF

#### What's next?


- \*Internal discussions of Mono County's role within the subpart C process
- \*Consider joining the process as a Cooperating Agency
  - \*Agreement as a future Board item
- \*Mono County Board of Supervisors is welcome to submit a formal letter or comment





## **CSA1 Connector Trails**

Create non-motorized multi-use trail system in Southern Mono County on USFS and BLM lands



### **Project Support**

### **Mono County General Plan**

- >Coordination with CSA 1
- >Promote complimentary uses with adjoining public lands
- >Long Valley: Provide for recreational and open-space uses

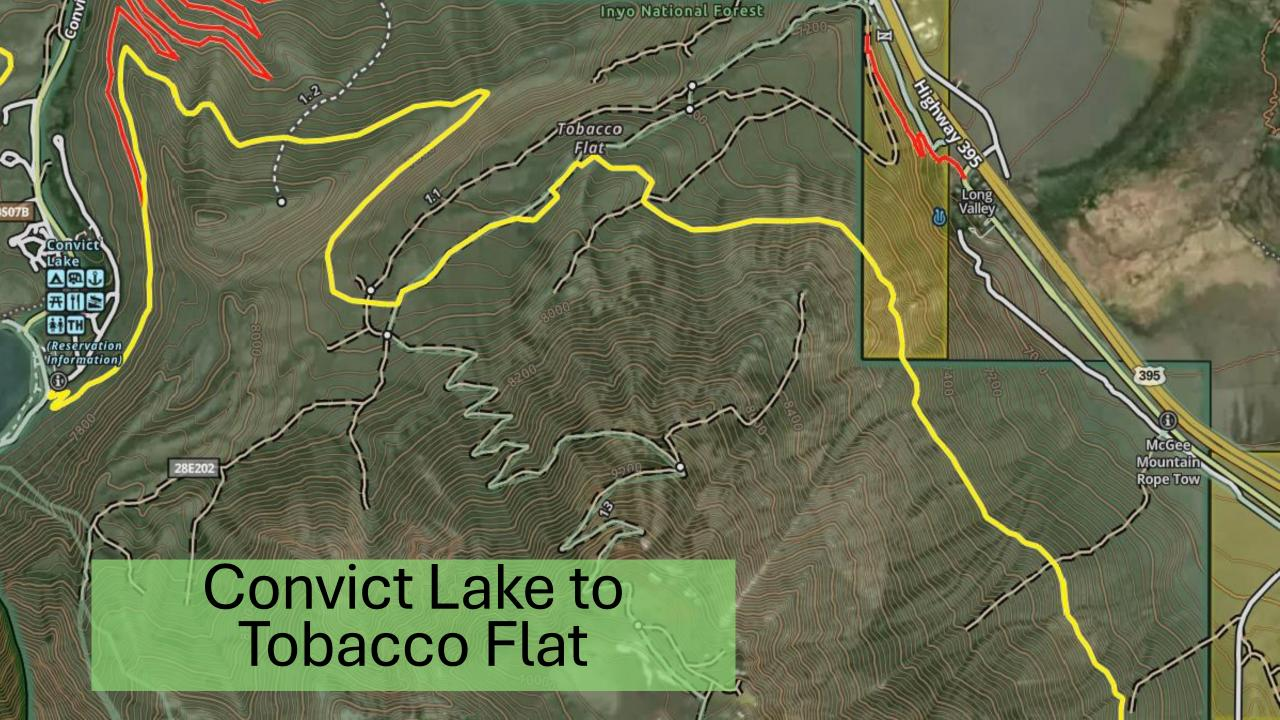
Mono County
Regional
Transportation
Plan

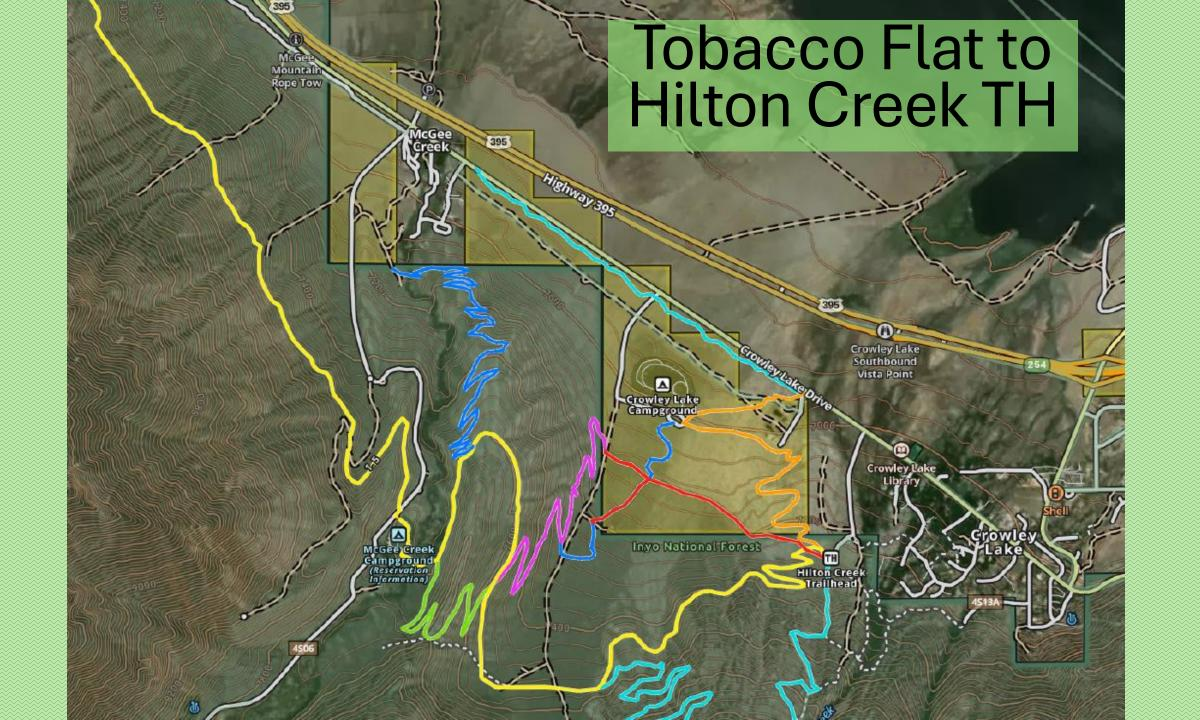
Mono County Trails and Bikes Plan

**Towns to Trails** 

Mono County SOAR Overall Work Plan









### **Project Considerations**

>Project includes use of existing trails, extensive construction of new trail, and use of existing public facilities as access nodes

>Involves both NEPA and CEQA environmental review

>Must be accepted into the INF and BLM's program of work

>Proposal: Alignment, CSA1 funding commitment, participating agency roles



### **Project Considerations**

- >Any project task within CSA1 boundaries is expected to be funded through CSA1
  - >Staff time
  - >Community outreach
  - >Environmental review
  - >Trail design and planning
  - >Trail construction
  - >Ongoing maintenance
- >Additional funding through INF, BLM or grants?



### **Next Steps**

- >Assess the INFs ranger district capacities to continually progress on this project
- >Meet with the BLM, assess interest and capacity



- >Develop and submit initial proposals to the INF and BLM
  - >Board approval
  - >Submitted by Mono County on behalf of CSA1, with letters of support from the community

## **CSA1 Connector Trails**

